

DERABIS COLLEGE

Derabish, Kendrapara, Odisha, 754289

Criterion VII

7.1 Institutional Values and Social Responsibilities

7.1.2 The Institution has facilities and initiatives for Alternate sources of energy and energy conservation measures, Management of the various types of degradable and nondegradable waste, Water conservation, green campus initiatives Disabled friendly, barrier free environment.




Principal DERABISHCOLLEGE



ada Mah 4 Derabishi, Odisha, India G8Q7+F3F, Dumukahat, Derabishi, Odisha 754289, India Lat 20.538173° Long 86.312928° 05/07/24 09:52 AM GMT +05:30

Google

the differ





Derabishi, Odisha, India G8P6+QQV, Dumukahat, Derabishi, ChasaKhanda, Odisha 754289, India Lat 20.537426° Long 86.311844° 05/07/24 09:57 AM GMT +05:30

Google

🧿 GPS Map Camera

-

102





Derabishi, Odisha, India G8Q7+H68, Derabishi, Odisha 754289, India Lat 20.537808° Long 86.313605° 05/07/24 09:57 AM GMT +05:30

10

Google

10





Derabishi, Odisha, India G8Q7+F3F, Dumukahat, Derabishi, Odisha 754289, India Lat 20.538452° Long 86.312716° 05/07/24 11:39 AM GMT +05:30

👰 GPS Map Camera

(F







Derabishi, Odisha, India G8Q7+F3F, Dumukahat, Derabishi, Odisha 754289, India Lat 20.53845° Long 86.312718° 05/07/24 11:39 AM GMT +05:30

ADMINISTRATIVE BLOCK

DUSTEIN



Derabishi, Odisha, India G8Q7+F3F, Dumukahat, Derabishi, Odisha 754289, India Lat 20.538314° Long 86.312914° 05/07/24 09:30 AM GMT +05:30

BLISS

💽 GPS Map Camera



Derabishi, Odisha, India G8Q7+F3F, Dumukahat, Derabishi, Odisha 754289, India Lat 20.53842° Long 86.312976° 05/07/24 09:29 AM GMT +05:30





Derabishi, Odisha, India G8Q7+F3F, Dumukahat, Derabishi, Odisha 754289, India Lat 20.538185° Long 86.312908° 05/07/24 09:32 AM GMT +05:30


👰 GPS Map Camera



Derabishi, Odisha, India G8Q7+JX9, Derabishi, Odisha 754289, India Lat 20.540123° Long 86.316282° 05/07/24 09:55 AM GMT +05:30




NON-BIODEGRADABLE WASTE



Derabishi, Odisha, India G8Q7+F3F, Dumukahat, Derabishi, Odisha 754289, India Lat 20.5382° Long 86.312964° 06/07/24 12:12 PM GMT +05:30

BIODEGRADABLE Waste

EOX



Derabishi, Odisha, India G8Q7+F3F, Dumukahat, Derabishi, Odisha 754289, India Lat 20.5382° Long 86.312964° 06/07/24 12:12 PM GMT +05:30

BIODEGRADABLE WASTE

Google

Derabishi, Odisha, India G8Q7+F3F, Dumukahat, Derabishi, Odisha 754289, India Lat 20.538181° Long 86.312931° 06/07/24 12:12 PM GMT +05:30

NON-BIODEGRADABLE WASTE


Google

💽 GPS Map Camera

Derabishi, Odisha, India G8Q7+F3F, Dumukahat, Derabishi, Odisha 754289, India Lat 20.538196° Long 86.312965° 06/07/24 12:12 PM GMT +05:30



RAMP



ChasaKhanda, Odisha, India G8Q6+6RX, ChasaKhanda, Derabishi, Lat 20.538127° Long 86.312689° 06/07/24 12:13 PM GMT +05:30

WASHROOM FOR DIVYANAG

Ţ

💽 GPS Map Camera

Derabishi, Odisha, India G8Q6+3XF, Derabishi, ChasaKhanda, Odisha 754289, India Lat 20.53805° Long 86.312633° 06/02/24 12:31 PM GMT +05:30

Google



ଟାଲ କରିବା ବୃଷ ରୋପଣ ସ୍ରକ୍ତିର କରିବା ସଭଷଣ

11 kg (109 kg 10

PLANT & TREE

ଗଛ ଲଗାନ୍ତୁ ସ୍ଥିସ୍ଥ ରୁହନ୍ତୁ ।

ଷର୍ବିହେଶ











